
















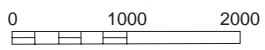


Midcoast LCP Update Project

Legend

-  General Plan: VERY LOW DENSITY RESIDENTIAL Zoning: RM-CZ Maximum Density: One parcel per 40-160 acres/ One house per parcel
-  General Plan: LOW DENSITY RESIDENTIAL Zoning: R-1/S-105 Minimum parcel size: 20,000 sq. ft. Maximum Density: One house per parcel.
-  General Plan: MEDIUM-LOW DENSITY RESIDENTIAL Zoning: R-1/S-94 Minimum Parcel Size: 10,000 sq. ft. Maximum Density: One house per parcel.
-  General Plan: MEDIUM DENSITY RESIDENTIAL Zoning: R-1/S-17 Minimum Parcel Size: 5,000 sq. f Maximum Density: One house per parcel.
-  General Plan: MEDIUM-HIGH DENSITY RESIDENTIAL Zoning: R-3-A (Affordable/ market housing mix) Minimum Parcel Size: None Maximum Density: One unit per 2,500 sq. ft. parcel area
-  General Plan: HIGH DENSITY RESIDENTIAL Zoning: R-3 Minimum Parcel Size: 5,000 sq. ft.v Maximum Density: One unit per 1,250 sq. ft. parcel area
-  General Plan: INSTITUTIONAL Zoning: R-1 or RM-CZ Permitted Uses: Public/ civic facilities, e.g. schools, hospitals, community centers; Residential
-  General Plan: NEIGHBORHOOD COMMERCIAL Zoning: C-1 Permitted Uses: Neighborhood serving trades and services; Residential (with use permit)
-  General Plan: COASTSIDE COMMERCIAL RECREATION Zoning: CCR Permitted Uses: Visitor serving facilities; e.g. restaurants and lodging; Residential (mixed use only)
-  General Plan: AIRPORT Zoning: M-1 Permitted Uses: Airport, light industrial
-  General Plan: INDUSTRIAL Zoning M-1 Permitted Uses: Light industrial, manufacturing and R&D Minimum parcel size: 5,000 sq.ft.
-  General Plan: INDUSTRIAL Zoning: W Permitted Uses: Waterfront/ marine industrial and light industrial Minimum parcel size: 5,000 sq.ft.
-  General Plan: PUBLIC RECREATION Zoning: RM-CZ Permitted Uses: Parks, recreation facilities, open space; Residential
-  General Plan: OPEN SPACE Zoning: COSC Permitted Uses: Community open space, public recreation and commercial recreation; Residential Minimum parcel size: 2 acres
-  General Plan: OPEN SPACE Zoning: RM-CZ Permitted Uses: Open space uses, recreation facilities; Residential Maximum Density: One parcel per 40-160 acres/One house per parcel
-  General Plan: AGRICULTURE Zoning: PAD Permitted Uses: Agriculture, open space compatible uses; Residential Maximum Density: One parcel per 40-160 acres/One house per parcel
-  AIRPORT OVERLAY (AO) DISTRICT

----- Urban/Rural Boundary
 - - - - - Project Area Boundary



Note: In some areas the zoning may vary from what is stated on the legend.